
























State (State)










File: Blocks 1,3_Identification of sample household & household characteristics

Overview

Type: Discrete Valid cases: 110313
Format: character Invalid: 0
Width: 2

CATEGORIES

Value	Category	Cases	
02	Andhra Pradesh	8077	 7.3%
03	Arunachal Pradesh	845	 0.8%
04	Assam	3747	 3.4%
05	Bihar	8747	 7.9%
06	Goa	468	 0.4%
07	Gujarat	4640	 4.2%
08	Haryana	1652	 1.5%
09	Himachal Pradesh	2128	 1.9%
10	Jammu & Kashmir	2255	 2.0%
11	Karnataka	4718	 4.3%
12	Kerala	4207	 3.8%
13	Madhya Pradesh	7812	 7.1%
14	Maharashtra	9165	 8.3%
15	Manipur	1287	 1.2%
16	Meghalaya	1317	 1.2%
17	Mizoram	1242	 1.1%
18	Nagaland	1091	 1.0%
19	Orissa	4047	 3.7%
20	Punjab	3828	 3.5%
21	Rajasthan	4630	 4.2%
22	Sikkim	1080	 1.0%
23	Tamil Nadu	8462	 7.7%
24	Tripura	1576	 1.4%

25	Uttar Pradesh	12795	 11.6%
26	West Bengal	7534	 6.8%
27	A & N Islands	718	 0.7%
28	Chandigarh	280	 0.3%
29	Dadra & Nagar Haveli	136	 0.1%
30	Daman & Diu	136	 0.1%
31	Delhi	1277	 1.2%
32	Lakshdweep	136	 0.1%
33	Pondicherry	280	 0.3%

Warning: these figures indicate the number of cases found in the data file. They cannot be interpreted as summary statistics of the population of interest.

Imputation and Derivation

DERIVATION

This variable has been derived from the variable "State Region" to enable the users to easily access state wise data.